

Community Wildfire Protection Plan

Town of Lake Cowichan & Cowichan Lake Fire Protection Service Area

Document 2 (CWPP Maps)

Strategic Wildfire Prevention Initiative

2017








Submitted on behalf of the LCFD by: Strathcona Forestry Consulting strathcona.fc@shaw.ca Submitted to: the Town of Lake Cowichan ifernandez@lakecowichan.ca

January 2018

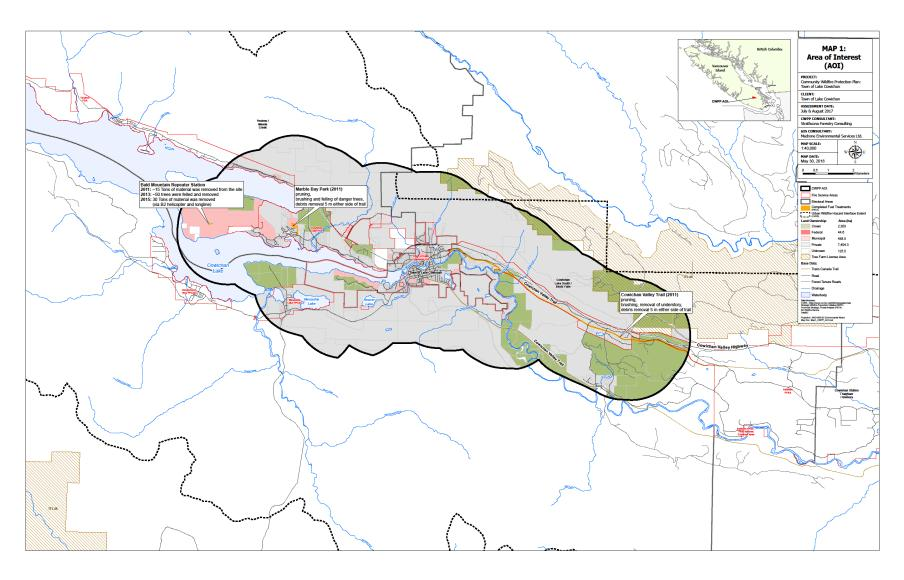
CWPP Document 2 (CWPP Maps)


List of Maps

- Map 1: Area of Interest (AOI): Lake Cowichan Fire Protection Service Area + 2 km WUI buffer
- Map 2: Values at Risk
- Map 3: Map 3: Fire Regime, Ecology and Climate Change
- Map 4A: Provincial Strategic Threat Analysis Threat Rating
- Map 4B: Provincial Strategic Threat Analysis Spotting Impact
- Map 4C: Provincial Strategic Threat Analysis Fire Head Intensity
- Map 4D: Provincial Strategic Threat Analysis Historical Fire Density
- Map 5: Fire History
- Map 6: Updated Fuel Types
- Map 7: Local Fire Risk
- Map 8: Fuel Treatment
- Map 9: FireSmart Communities

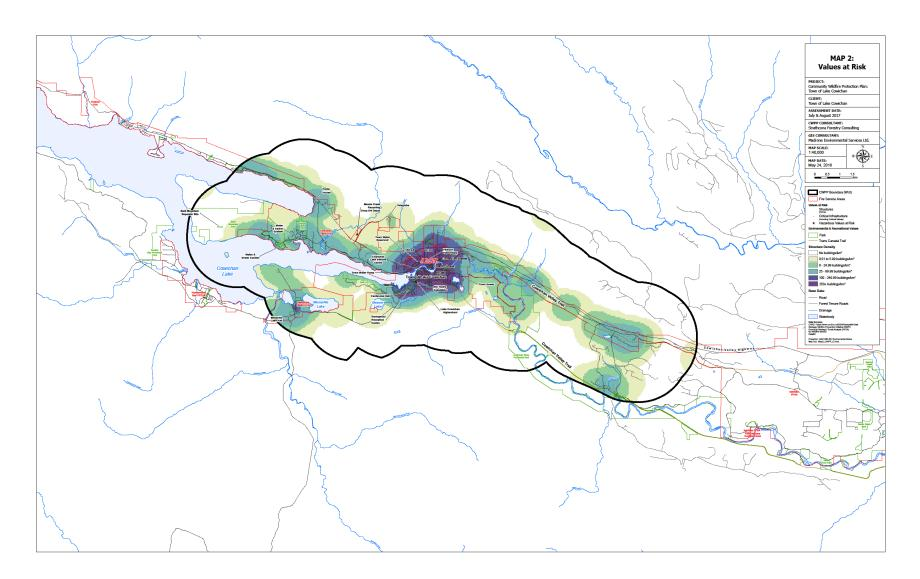


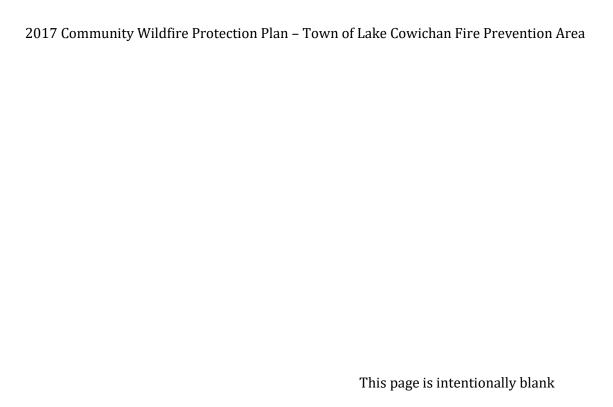
Map 1: Area of Interest (AOI)

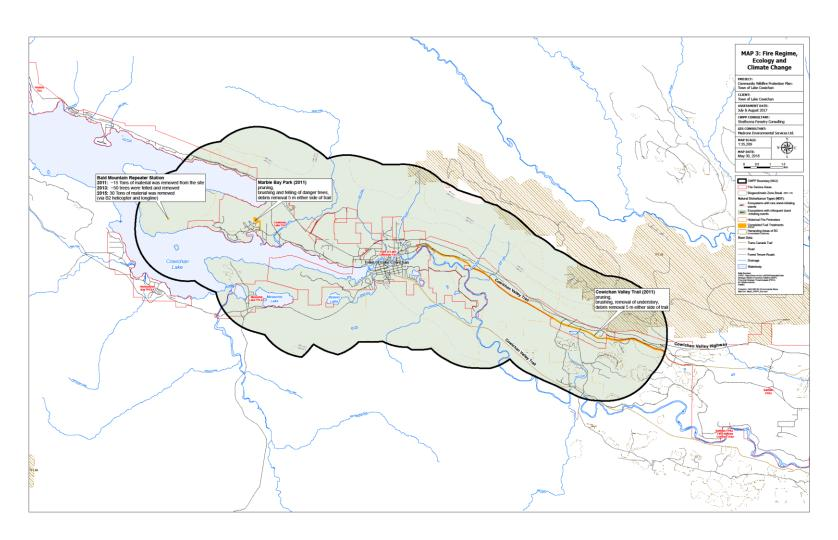




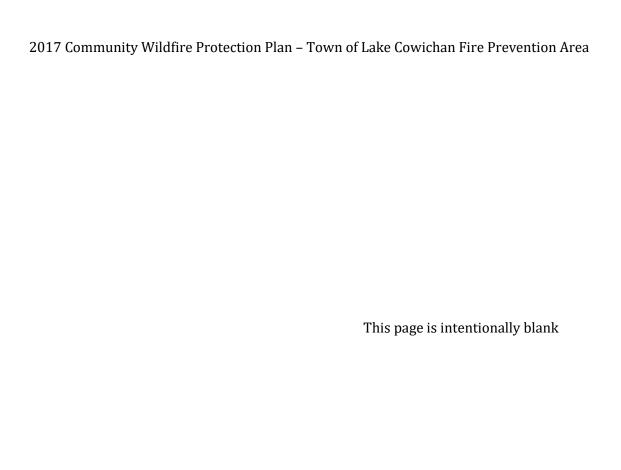
Map 2: Values at Risk



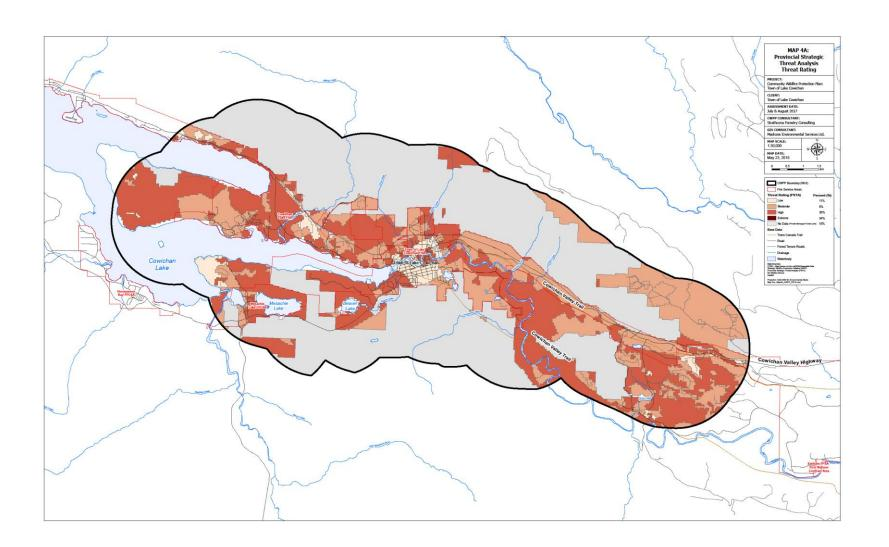


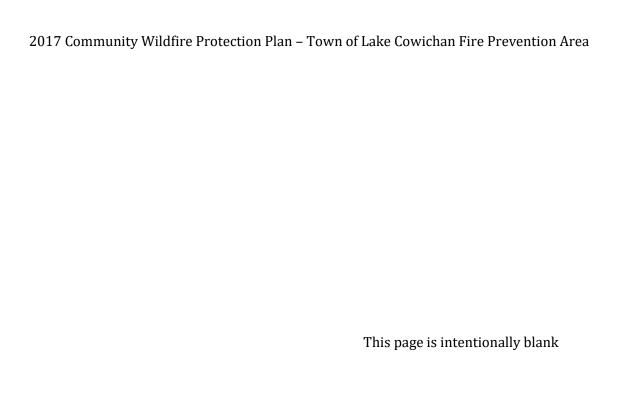


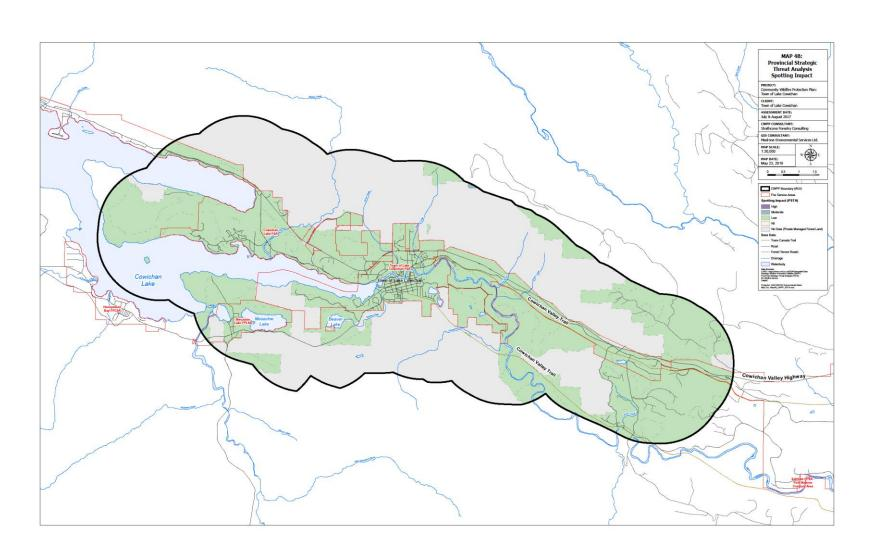
Map 3: Fire Regime, Ecology and Climate Change



Map 4A: Provincial Threat Analysis Threat Rating



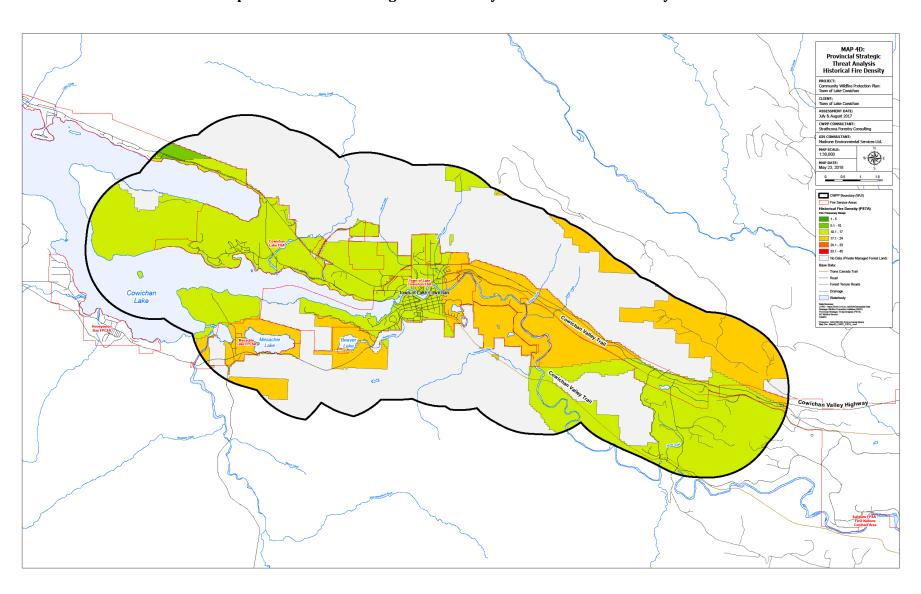




Map 4B: Provincial Threat Analysis Spotting Impact

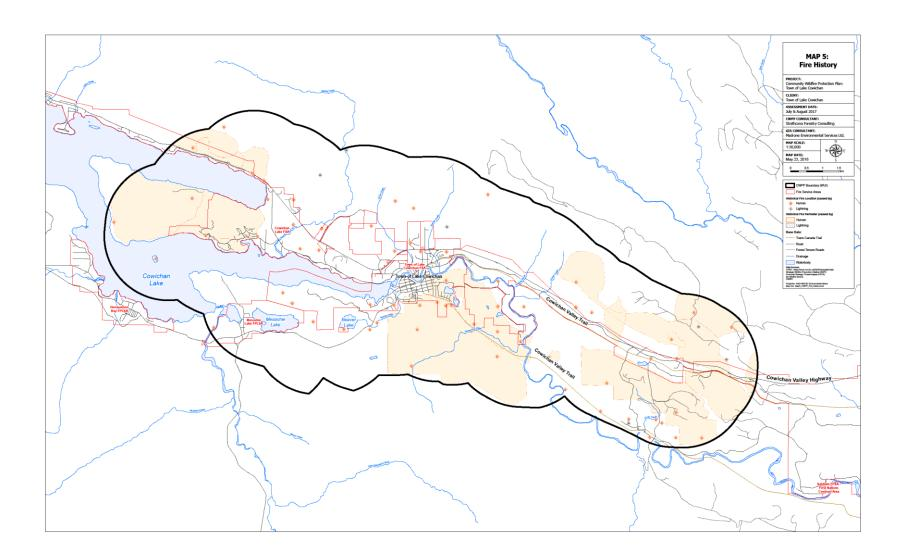
MAP 4C: Provincial Strategic Threat Analysis Fire Head Intensity CLIENT: Town of Lake Cowicha ASSESSMENT DATE: July & August 2017

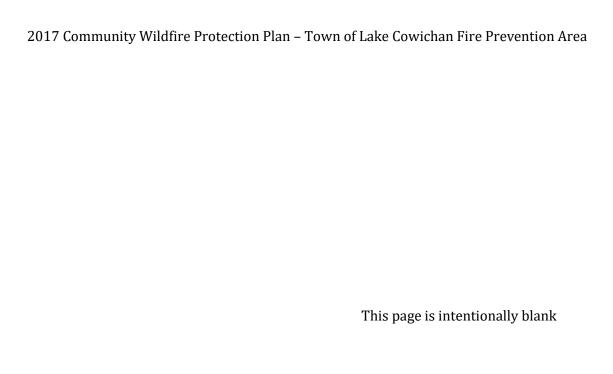
Map 4C: Provincial Strategic Threat Analysis Fire Head Intensity



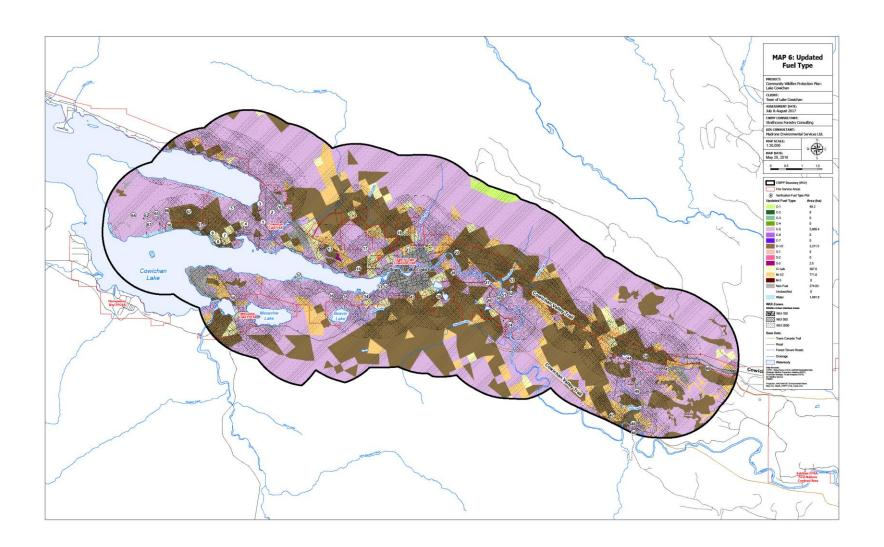
Map 4D: Provincial Strategic Threat Analysis Historical Fire Density

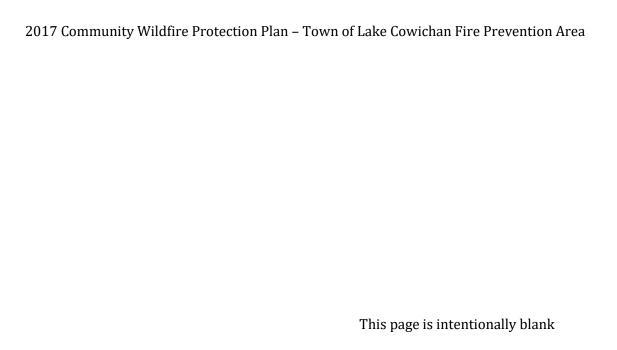
Map 5: Fire History



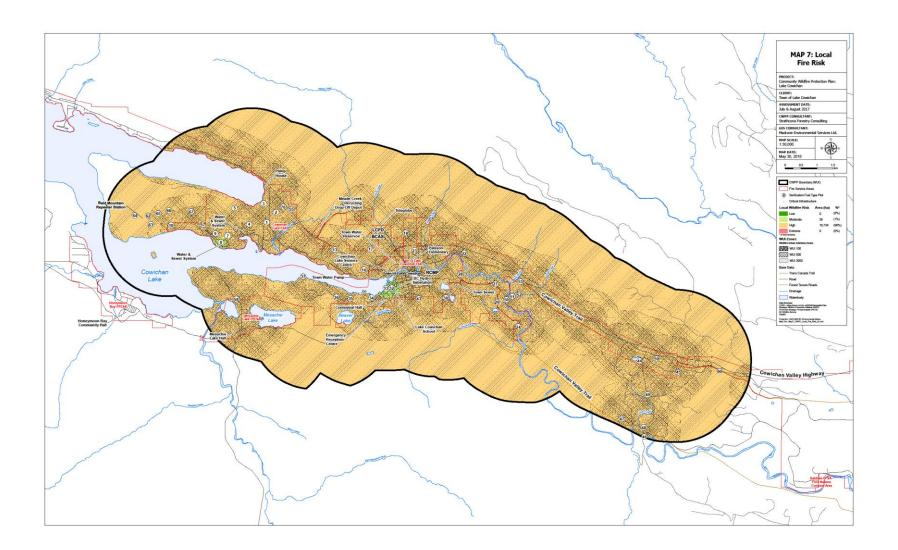


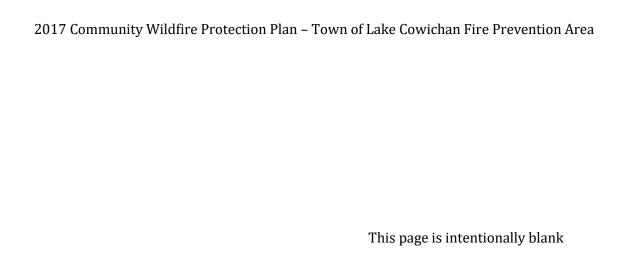
Map 6: Updated Fuel Type



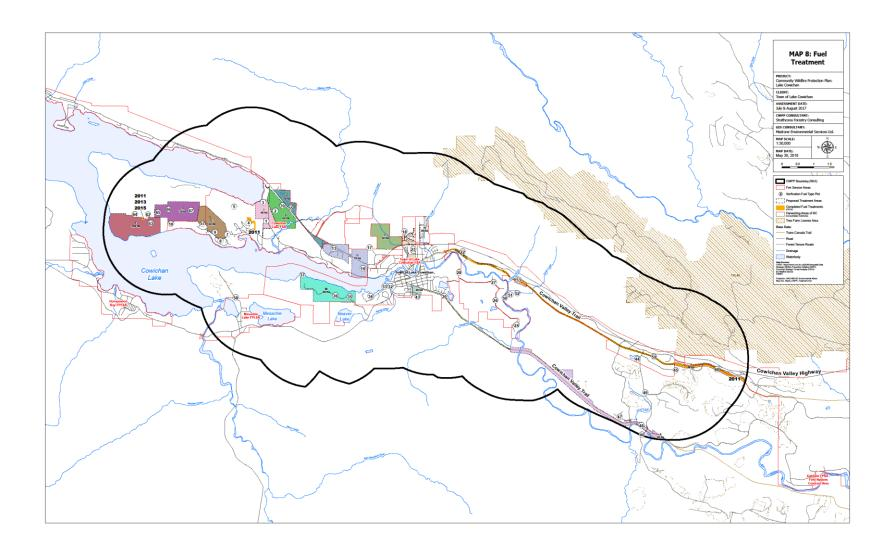


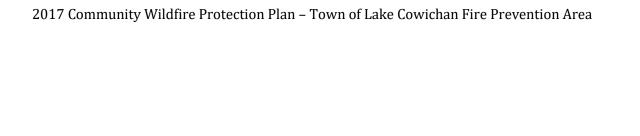
Map 7: Local Fire Risk





Map 8: Fuel Treatment





Map 9: FireSmart Communities

